
Butte County Association of Governments

Unmet Transit Needs Assessment – 2018/2019



Adopted May 24, 2018

For information or questions regarding this assessment, please contact

Butte County Association of Governments

Butte County Association of Governments326 Huss Drive, Suite 150Chico, CA 95928Phone (530) 809-4616Fax (530) 879-2444

www.bcag.org www.blinetransit.com

TABLE OF CONTENTS

INTRODUCTION	1
Executive Summary	1
Requirements	2
Background	3
DEMOGRAPHIC INFORMATION	3
Transit Dependent Groups	3
Demographic Data	4
Transit Dependency Indicators in Butte County	4
ADEQUACY OF EXISTING TRANSIT SERVICES	7
Overview	7
Description of Local Public Transit Services	7
FY 2017/18 B-Line Service Plan	7
B-Line Paratransit	16
Description of Other Transportation Services Available in Butte County	17
Adequacy of Transit Service for Transit Dependent Groups	17
COMMUNITY OUTREACH	18
ANALYSIS OF COMMENTS RECEIVED	19
Definitions of "Unmet Transit Needs" and "Reasonable to Meet"	19
Comments that are NOT defined as an "Unmet Transit Need"	20
Analysis Requirements and Assumptions	20
Analysis of Public Testimony	21
UNMET TRANSIT NEEDS FINDINGS AND RECOMMENDATIONS	25
Recommendations	25
Social Service Transportation Advisory Council Review	255



Introduction

Executive Summary, Requirements and Background

Executive Summary

Each year, pursuant to the California state Transportation Development Act (TDA) law, the Butte County Association of Governments (BCAG) must identify any unmet public transit needs that may exist in Butte County in order to receive state funding. If unmet transit needs are found, a further determination must be made as to whether or not those needs are reasonable to meet.

The purpose of the Transit Needs Assessment is to document these needs and findings and identify the process in which Butte County Association of Governments (BCAG) conducted this assessment for Butte County.

BCAG is the Regional Transportation Planning Agency (RTPA) for Butte County, as designated by the Secretary of the Business Transportation & Housing Agency for the State of California. Since July 2005, BCAG has also been the administrator and operator for Butte Regional Transit, "B-Line", a consolidated public transit system serving the cities, town and county. The RTPA and transit agency are two separate functions of BCAG, with separate staff and separate budgets. The BCAG Joint Powers Agreement consolidates all administrative and operating responsibilities for public transit under the BCAG Board.

As a result of the consolidation, routes and fare structures better serve Butte County residents by improved service with timed transfers and consistent headways for ease of use, elimination of duplication between systems, a uniform fare structure and comprehensive customer service.

Based on public feedback during the Unmet Transit Needs workshops and public transit comment cards received, BCAG evaluates the system on an ongoing basis. As a result of the feedback received since the consolidation took effect, BCAG has continued to implement changes as able to.

During the 2010/11 fiscal year B-Line underwent multiple route and timing changes based upon the results of a Market Based Transit Study. Major changes included: an increase in service hours in Oroville, improved service to Kelly Ridge, the consolidation of routes 1, 6 and 10 in Chico into a single route (15) with increased frequency and the general improvement of connectivity of all routes. These changes led to an overall ridership increase of 11% in fiscal year 2011/12, which equated to a record 1,306,255 passengers on the B-Line.

Other significant system changes over the past several years included the addition of an early morning commuter route for Paradise as well as the addition of a midday route 20 to Oroville, both due to increased ridership demands. During the 14/15 year route 15s was divided into two bi-directional routes (14&17) to allow for more efficient service. Significant non-operational changes have included the installation of over fifty new bus stop shelters throughout the system, installation of schedule holders at all bus stops and visual/audio enunciators in all fixed route buses. During the 2013/14 fiscal year the B-Line Tracker was launched, which enables passengers to access real-time bus arrive time. During the 2014/15 FY B-Line went live on Google Maps. During the 2016/17 FY Map My Bus (the DoubleMap app) went live, which allows passengers to visually track their bus on a map and receive the arrival time at their stop.

BCAG/B-Line has also partnered with the City of Oroville to construct a new Oroville Transit Center, located at Mitchell and Spencer Ave., which opened in November 2011. This transit center provides safe, covered seating, designated bus only pull-outs, driver and public restrooms and improved lighting and streetscape for Oroville transit users.

During the 2015/16 FY, the offices of BCAG/B-Line relocated to 326 Huss Drive, Chico. This new facility incorporates not only the administrative offices, but houses the entire transit operation. This includes the contracted services (currently provided by Transdev) for drivers, dispatchers and mechanics.

During the 2016/17 FY, service to the Chico Airport Industrial Park (Route 52) was established as part of a Low Carbon Transit Operations Program (LCTOP) grant.

Ridership on transit in general has been decreasing over the past few years. This is a nationwide problem and Butte County is not immune from that trend. Lower gas prices, combined with more affordable low-cost automobiles, have allowed more people the opportunity to own and operate personal cars. This combination has reduced the dependence on public transit of the lower income population, which traditionally makes up the largest percentage of transit users.

Findings for FY 2018/19

After analysis of all testimony received during the 2017/18 fiscal year Unmet Transit Needs process, BCAG finds that there are no Unmet Transit Needs that are Reasonable to Meet.

Requirements

State law, as presented in the Transportation Development Act, requires BCAG to ensure that reasonable needs are met before TDA funds can be used for non-transit purposes. In conducting the annual transit needs assessment, BCAG's role is to perform the following:

- 1) Establish and consult with the Social Services Transportation Advisory Council.
- 2) Assess the size and location of groups likely to be transit-dependent or transitdisadvantaged; such as the elderly, disabled and persons of limited means.
- 3) Assess the adequacy of existing public transportation services or the potential for new service to meet the needs of these groups.

- 4) Hold at least one unmet transit needs hearing to gather comments on needs that exist.
- 5) Adopt findings about unmet transit needs by the Butte County Association of Governments Board of Directors.

Background

The Transportation Development Act (TDA) was signed by the Governor on November 4, 1971 and became effective July 1, 1972. Several bills have amended the TDA over time. The TDA provides a State funding source for use by local jurisdictions at the county level to improve existing public transportation and encourage regional public transportation coordination.

In Butte County, this source can also provide funding for local street and road projects when certain conditions are met. The main purpose and priority of TDA, however, is to provide funding for public transportation. Even though BCAG's Unmet Transit Needs findings are made on an annual basis, the assessment process continues throughout the year. Comment cards are placed on all buses and telephone calls and e-mails are received and recorded throughout the year.



Demographic Information

Transit Dependent Groups and Demographic Data

Transit Dependent Groups

As per the Public Utilities Code Section 99401.5, an annual assessment is required to determine the size and distribution of groups likely to be transit-dependent or transit-disadvantaged. Transit dependency is generally defined as dependency upon public or private transportation services by persons that are either unable to operate a vehicle, or do not have access to a vehicle. The elderly, youth, persons with disabilities and low-income households are more likely to be transit-dependent than the general population.

For the purposes of this document elderly are considered to be individuals age 65 years old and older and persons of limited means are considered to be those with incomes below the poverty threshold as defined by the federal government.

Demographic Data

The determination of the size and location of identifiable groups likely to be transit dependent is based on information currently available from the 2010 census as well as 2017 population estimates. BCAG is the U.S. Census designated Affiliate Data Center for Butte County. This data is important to this analysis because studies have shown that age and income have a high correlation with automobile usage and transit dependency. Persons age 65 and over as well as youth are separated as a subset of the total population figures. These individuals are more likely to use transit services based solely on their age and also qualify for reduced fares.

City, County, or Census Designated Place	Population Estimate	Percentage of Population Ages 5-19 and 65 and above	*Percentage of Population Below Poverty Level
Biggs	2,010	34%	18%
Butte County	221,578	35%	13%
Concow	539	37%	7%
Durham	5,743	37%	4%
Chico	87,517	31%	14%
Cohasset	808	33%	6%
Forest Ranch	1,064	45%	6%
Gridley	6,584	35%	16%
Magalia	11,467	41%	12%
Oroville East	8,782	42%	9%
Oroville South	6,058	36%	25%
Oroville	16,015	34%	1 9%
Thermalito	6,911	37%	24%
Palermo	5,419	38%	20%
Paradise	26,246	39%	10%
Yankee Hill	242	46%	22%

Table 1: TRANSIT DEPENDENT INDICATORS - Select Census Designated Places (CDPs)

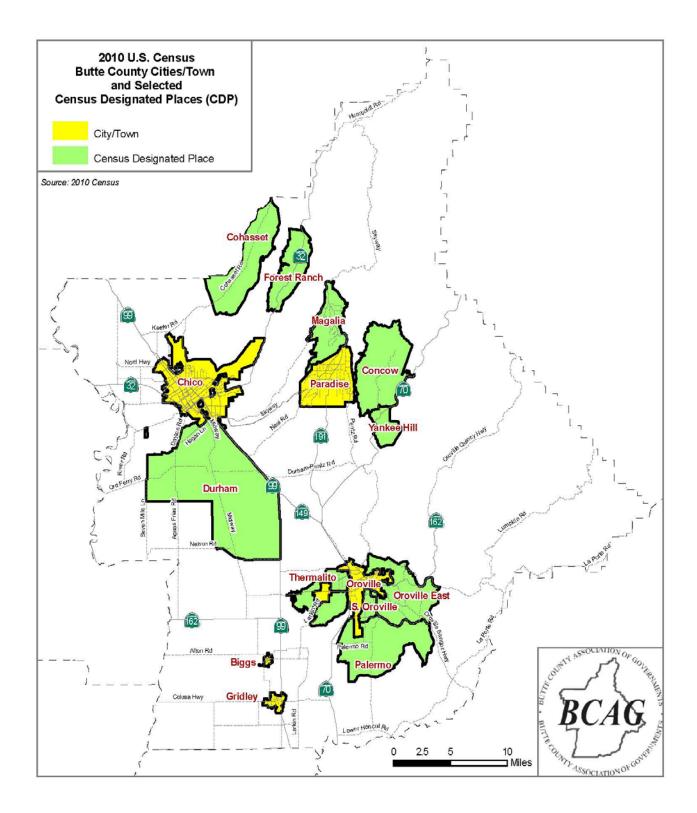
Data Sources: 2010-2014 American Community Survey population and age data (S0101) and poverty data (DP03).

Transit Dependency Indicators in Butte County

The purpose of this table is to document population percentages in census designated places in Butte County that have groups that are transit dependent and transit disadvantaged. This information will help BCAG with its ongoing transit planning efforts.

Age Indicators (40% and above) - Table 1 identifies transit dependent groups from ages 5-19 and ages 65 and above by population percentages. These census designated places with high percentages of aged population are highlighted in this table by bold and large print. **Poverty Indicators (19% and above) -** Table 1 identifies transit dependent families that are at poverty levels* by census designated places. These poverty indicators are highlighted in this table by bold and large print.

*Following the Office of Management and Budget's (OMB's) Directive 14, the Census Bureau uses a set of money income thresholds that vary by family size and composition to detect who is poor. If the total income for a family or unrelated individual falls below the relevant poverty threshold, then the family or unrelated individual is classified as being "below the poverty level."



Chapter

Adequacy of Existing Transit Services

Overview

BCAG is required to analyze the adequacy of the existing public and specialized transportation services including privately and publicly provided services as per the Transportation Development Act, P.U.C. Section 99401.5.

Description of Local Public Transit Services

FY 2017/18 B-Line Service Plan

All transit information and maps can be found at www.blinetransit.com.

Fixed Route Services

Six intercity fixed-routes are provided on the B-Line. They are summarized below.

Route 20 Chico – Oroville. This intercity route operates between Chico and Oroville seven days a week. Weekday service begins at 5:50 AM and ends at 8:00 PM. Weekend service begins at 7:50 AM and ends at 6:00 PM. Weekday headways on Route 20 are 60 minutes peak, and 120 minutes midday; and weekend headways are 120 minutes. Total round-trip between Chico and Oroville is approximately one hour and 50 minutes with a layover in Oroville.

The major stops and timepoints on Route 20 are: Chico Transit Center, Fir Street Park and Ride, Forest Ave Xfer (WalMart & Bank), Butte County Administration and Oroville Transit Center (Mitchell & Spencer).

Route 30 Oroville – Gridley – Biggs. Route 30 operates between Oroville and Biggs with stops in Palermo and Gridley, Monday through Saturday. Weekday service begins in Oroville at 7:45 AM and ends in Oroville at 4:50 PM. Saturday service begins at 8:47 AM and ends at 5:00 PM. Weekday headways are approximately four hours and Saturday headways are 180 minutes. There is a five-minute layover in Biggs and vehicles go out of service in Oroville between each return trip. Total round-trip travel time between Oroville and Biggs is approximately one hour and 40 minutes.

The major stops and timepoints on Route 30 are: Oroville Transit Center (Mitchell & Spencer), Lincoln & Palermo (Palermo), Heritage Oaks Mall (Gridley) and 6th and B Streets in Biggs.

Route 31 Paradise – Oroville. Route 31 provides one morning trip and one evening trip between Paradise and Oroville on weekdays only. The morning trip begins at the Paradise Transit Center at 6:45 AM and arrives at the Oroville Transit Center (Mitchell & Spencer) at 7:33 AM. The evening trip leaves the Oroville Transit Center at 5:05 PM and ends in Paradise at 5:56 PM. The total travel time between Paradise and Oroville is approximately 50 minutes. Vehicles will go out of service at the end of each trip.

Major stops and timepoints on Route 31 are: Almond & Birch (Paradise), Clark & Wagstaff (Paradise), Clark & Pearson (Paradise), County Public Works (Oroville) and the Oroville Transit Center (Mitchell & Spencer).

Route 32 Gridley – Chico. Route 32 provides one morning trip and one evening trip between Gridley and Chico on weekdays only. The morning trip begins in Biggs at 6:40 AM, serves Gridley at 6:51 AM and arrives at the Chico Transit Center at 7:40 AM. The evening trip leaves the Chico Transit Center at 5:20 PM and ends in Biggs at 6:20 PM. The total travel time between Gridley and Chico is approximately 60 minutes. Vehicles will go out of service at the end of each trip.

Major stops and timepoints on Route 32 are: City Hall - 6th & C St (Biggs), Spruce & SR 99 (Gridley), Midway & Durham Dayton Hwy (Durham), and the Chico Transit Center.

Route 40 Paradise – Chico. Route 40 provides service between Paradise and Chico, seven days a week. Weekday service (Eastbound) begins in Chico at 6:50 AM and ends in Paradise at 7:03 PM and weekday service (Westbound) begins in Paradise at 6:00 AM and ends in Chico at 7:26 PM. Weekday headways are approximately 120 minutes, with more frequent service during the evening peak hours. Saturday service (Eastbound) begins at 7:50 AM in Chico and ends at 7:03 PM in Paradise and Saturday service (Westbound) begins at 8:44 AM in Paradise and ends at 6:00 PM in Chico. Sunday service (Eastbound) begins at 9:50 AM in Chico and end at 5:03 PM in Chico and Sunday service (Westbound) begins at 10:44 AM in Paradise and end at 6:00 PM in Chico. Round trip travel times between Paradise and Chico are approximately an hour and 52 minutes with a 10-minute layover scheduled in Paradise. For most runs, Route 40 alternates with Route 41.

Major stops and timepoints on Route 40 are: Chico Transit Center, Forest Ave Xfer @ WalMart (Chico), Almond & Birch (Paradise) and Skyway & Wagstaff (Paradise).

Route 41 Magalia – Chico. Route 41 provides service between Magalia and Chico, weekdays. Eastbound service begins in Chico at 7:20 AM and ends in Magalia at 6:24 PM and the Westbound service begins in Magalia at 5:50 AM and ends in Paradise at 6:53 PM. Headways are approximately 130 minutes, with some variation during the peak hours. Round trip travel times between Magalia and Chico are approximately two hours and 10 minutes. For most runs, Route 41 alternates with Route 40. Saturday service is available between Magalia and Paradise on three round trip loops, one in the morning, one midday and one in late afternoon.

Major stops and timepoints on Route 41 are: Skyway & Colter (Paradise Pines), Lakeridge @ Holiday Market (Magalia), Skyway & Wagstaff (Paradise), Almond & Birch (Paradise), Forest Ave Xfer (WalMart & Bank) (Chico) and the Chico Transit Center.

In Chico, there are eleven local fixed routes. It is important to note that most routes in Chico are timed to depart the Chico Transit Center at approximately 0:50 minutes past the hour in the mornings and 0:10 minutes past the hour in the afternoons. Also, many of the routes in the system are through-routed (interlined) with each other to improve connectivity and reduce the number of vehicles that are required to operate service. Each of the Chico routes is summarized below.

Route 2 – Mangrove. Route 2 provides service between the Chico Transit Center and Ceres & Lassen via Mangrove and Cohasset. Service is provided every 30-minutes during the peak morning hours and every 60-minutes at all other times of the day. Monday through Friday service begins at 6:15 AM at Ceres & Lassen and ends at Ceres & Lassen at 8:34 PM. Saturday service begins at 8:15 AM at Ceres & Lassen and ends at 7:00 PM at the Chico Transit Center. Round trip running time on Route 2 is approximately 45 minutes with layover time at the Chico Transit Center. During peak times Route 2 is through-routed with Route 7 at Ceres & Lassen.

Major stops and timepoints along Route 2 are: The Chico Transit Center, 5th & Mangrove, Parmac & Rio Lindo, North Valley Plaza and Ceres & Lassen.

Route 3 – Nord/East. Route 3 provides service between the Chico Transit Center and North Valley Plaza via Nord and East. Service is provided every 60-minutes at most times of the day with the exception of several AM peak-hour times where service increases to 30-minutes. Monday through Friday service on Route 3 begins at 6:18 AM at North Valley Plaza and ends at 9:00 PM at the Chico Transit Center. Saturday service begins at 8:50 AM at North Valley Plaza and ends at 7:00 PM at the Chico Transit Center. Round trip running time on Route 3 is 49 minutes with layover time at the Chico Transit Center. Route 3 is through-routed with Route 4 at North Valley Plaza.

Major stops and timepoints on Route 3 are: Chico Transit Center, West 8th Avenue & Nord, East & Nord, East & Esplanade and North Valley Plaza.

Route 4 – First/East. Route 4 provides service between the Chico Transit Center and North Valley Plaza via E. First, Manzanita and East. Service is provided every 60-minutes at most times of the day with limited 30-minute service during peak hours. Monday through Friday service begins at 6:15 AM at North Valley Plaza and ends at 9:00 PM at the Chico Transit Center. Saturday service begins at the Chico Transit Center at 8:50 AM and ends at the Chico Transit Center at 7:00 PM. Round trip running time on Route 4 is 49 minutes with layovers at the Chico Transit Center and North Valley Plaza. Route 4 is through-routed with Route 3 at North Valley Plaza.

Major stops and timepoints on Route 4 are: Chico Transit Center, Chico Junior HS, First & Longfellow, Pleasant Valley HS and North Valley Plaza.

Route 5 – East 8th Street. Route 5 provides service between the Chico Transit Center and the Chico Mall via E. 8th/E. 9th and Forest. Service is provided every 60-

minutes most of the time on weekdays with limited 30 minute AM and PM peak hour service and every 60-minutes on Saturdays. Monday through Friday service begins at 6:15 AM at the Forest Ave Xfer (Bank) and ends at 8:34 PM at the Forest Ave Xfer (Bank). Saturday service begins at 8:15 AM at the Forest Ave Xfer (Bank) and ends at 7:00 PM at the Chico Transit Center. Round trip running time on Route 5 is 49 minutes with a layover at the Chico Transit Center.

Major stops and timepoints on Route 5 are: Chico Transit Center, 9th Street & Pine, 8th Street and Highway 32, 8th Street and Olive and the Forest Ave Xfer (Bank).

Route 7 – Courthouse/East. Route 7 provides service between North Butte County Courthouse and Pleasant Valley High School via E. 20th St, Forest Ave, Bruce and Manzanita to Ceres/Lassen. Route 7 is the only route in Chico that does not provide service to the Chico Transit Center. Monday through Friday service on Route 7 provides three runs, peak AM and PM hours, and one mid-day run. Service on Monday through Friday begins at 6:45 AM at the North Butte County Courthouse and ends at 5:30 PM at Ceres and Lassen. Route 7 is through-routed with Route 2 at Ceres and Lassen. Round trip running time on Route 7 is 51 minutes.

Major stops and timepoints on Route 7 are: Forest Ave Xfer (Bank), Marsh Junior HS, Pleasant Valley HS and, Ceres & Lassen.

Route 8 – Nord. Route 8 is a student shuttle that directly connects CSU-Chico with student neighborhoods northwest of the campus. Route 8 also provides a connection to other routes at the Chico Transit Center at 2nd and Salem. Route 8 provides 30-minute service Monday through Friday only while CSU-Chico is in session. Monday through Friday service begins at 7:34 AM at Nord & University Village Apt. and ends at 9:34 PM at the Chico Transit Center. Friday service ends at 4:04 PM at the Chico Transit Center. Round trip running time on Route 8 is 24 minutes and there is no scheduled layover time between runs. Route 8 is through routed with Route 9 at the Chico Transit Center.

Route 9 – Oak/Warner/Cedar. Route 9 is also a student shuttle that directly connects CSU-Chico with student neighborhoods north and south of the campus. Route 9 also provides a connection to other routes at the Chico Transit Center at 2nd & Salem. Like Route 8, Route 9 provides 30-minute service Monday through Friday only while CSU-Chico is in session. Monday through Friday service begins at 7:33 AM at 4th Avenue & Cedar and ends at 10:01 PM at the Chico Transit Center. Friday service ends at 4:01 PM at the Chico Transit Center. Round trip running time on Route 9 is 27 minutes and there is no scheduled layover time between runs. Route 9 is through-routed with Route 8 at the Chico Transit Center.

Route 9C- Cedar Loop. Route 9C is a limited service loop that only operates when the regular Route 9 (Student Shuttle) is not running, including: Fridays after 4 PM (year round), Saturdays year round and CSUC breaks. Friday afternoon service begins at 5:10 PM at the Chico Transit Center and ends at 8:24 PM at the Chico Transit Center. Monday through Friday service, when the regular Route 9 is not running, begins at 7:50 AM at the Chico Transit Center and ends at 8:24 PM at the Chico Transit Center. Saturday service begins at 8:30 AM at the Chico Transit Center and ends at 6:24 PM at the Chico Transit Center.

Route 14 – Park/Forest/MLK. Route 14 provides service from the Chico Transit Center to Park Ave/MLK/Forest Ave. Route 14 services E 20th St & Forest & MLK in a clockwise loop. At the Chico Transit Center, Route 14 interlines with Route 15. Monday through Friday Route 14 provides 20-minute service during AM and PM peak hours and 30-minute service throughout the rest of the day and 60 minutes in the evenings. Saturday Route 14 provides 60-minute service. Round trip running time on Route 14 is approximately 35 minutes for each loop. Route 14 Monday through Friday service begins at 6:18 AM at the Forest Ave Xfer (WalMart) and ends at 9:45 PM at Chico Transit Center. Saturday service begins at 7:50 AM at Chico Transit Center and ends at 6:45 PM at Chico Transit Center.

Major stops and timepoints on Route 14 are: Chico Transit Center, 20th St & E. Park, Forest Ave Xfer (WalMart), and E. Park & MLK.

Route 15 – Esplanade/Lassen. Route 15 provides service along the Esplanade and Lassen Ave corridor; between Ceres/Lassen and the Chico Transit Center. Monday through Friday Route 15 provides 20-minute service during AM and PM peak hours and 30-minute service throughout the rest of the day and 60 minutes in the evenings. Saturday Route 15 provides 60-minute service. Round trip running time on Route 15 is approximately 45 minutes for each loop. Route 15 Monday through Friday service begins at 6:15 AM at Ceres & Lassen and ends at 9:34 PM at Ceres & Lassen. Saturday service begins at 7:50 AM at the Chico Transit Center and ends at 6:34 PM at Ceres & Lassen. Route 15 is through routed with Route 14 at the Chico Transit Center.

Major stops and timepoints on Route 15 are: Chico Transit Center, Esplanade & 5th, Esplanade & East, Lassen & Cohasset and Ceres & Lassen.

Route 16 – Esplanade/SR 99. Route 16 provides service from the Chico Transit Center to Esplanade and SR 99. Route 16 provides 60 minute service Monday through Saturday. Round trip running time on Route 16 is 52 minutes for each loop. Monday through Friday service begins at 6:55 AM at Esplanade & SR 99 and ends at 6:55 PM at Esplanade & SR 99. Saturday service begins at 7:55 AM at Esplanade & SR 99 and ends at 5:55 PM at Esplanade & SR 99. Route 16 is through routed with Route 17 at the Chico Transit Center.

Major stops and timepoints on Route 16 are: Chico Transit Center, Esplanade & 5th, Rio Lindo & Parmac, East & Esplanade and Esplanade and SR 99.

Route 17 – Park/MLK/Forest. Route 17 provides service from the Chico Transit Center to Park Ave/MLK/Forest Ave. Route 17 services E 20th St & MLK & Forest in a counter-clockwise loop. At the Chico Transit Center, Route 17 interlines with Route 16. Route 17 provides 60-minute service throughout the entire day. Round trip running time on Route 17 is 35 minutes for each loop. Route 17 Monday through Friday service begins at 7:30 AM at Chico Transit Center and ends at 6:05 PM at Chico Transit Center.

Major stops and timepoints on Route 17 are: Chico Transit Center, 20th St & E. Park, E. Park & MLK, and Forest Ave Xfer (Bank).

Both Oroville and Paradise also have local fixed route service. These services are summarized below.

Route 24 – Thermalito. Route 24 provides service from the Oroville Transit Center (Mitchell & Spencer) along Mitchell and Feather River Blvd to Thermalito and Butte County Public Works/Administration. Route 24 provides 60-minute service Monday through Friday with a 1 hour layover midday. Service begins at 6:34 AM at the Oroville Transit Center (Mitchell & Spencer) and ends at 7:30 PM at the Oroville Transit Center (Mitchell & Spencer). Route 24 is timed to connect with the Route 20 at Butte County Public Works for transfers to Chico. Total round trip running time on Route 24 is 36 minutes. Route 24 is through routed with Route 27.

Major stops and timepoints on Route 24 are: Oroville Transit Center (Mitchell & Spencer), 14th & Grand and Public Works/Administration.

Route 25 – Oro Dam. Route 25 provides service from the Oroville Transit Center (Mitchell & Spencer) to the WalMart and Downtown. Route 25 provides 60-minute service Monday through Friday with a 1 hour layover midday. Service begins at 6:12 AM at the Oroville Transit Center (Mitchell & Spencer) and ends at 6:50 PM at the Oroville Transit Center (Mitchell & Spencer). Total round trip running time on Route 25 is 18 minutes. Route 25 is through routed with Route 26.

Major stops and timepoints on Route 25 are: Oroville Transit Center (Mitchell & Spencer) and WalMart.

Route 26 – Olive Highway/Kelly Ridge. Route 26 provides service from the Oroville Transit Center (Mitchell & Spencer) along Olive Highway to Gold Country Casino and Kelly Ridge as well as serving the Orange and Acacia area. Monday through Friday Route 26 provides 60-minute service to South Oroville and Gold Country Casino and alternating 120 minute service to Kelly Ridge (5 trips per day) and the Orange & Acacia area (6 trips per day). Service begins at 6:33 AM at the Oroville Transit Center (Mitchell & Spencer) and ends at 6:21 PM at the Oroville Transit Center (Mitchell & Spencer). Total running time for Route 26 is between 28 and 34 minutes depending on which alternate loop it is running. Route 26 is through routed with Route 25.

Major stops and timepoints on Route 26 are: Oroville Transit Center (Mitchell & Spencer), D St & Meyers, Gold Country Casino, Kelly Ridge & Royal Oaks, Oroville Hospital and Orange & Acacia.

Route 27 – South Oroville. Route 27 provides service from the Oroville Transit Center through South Oroville to Las Plumas High School. Route 27 provides 60-minute service Monday through Friday, with a 1 hour layover at 10 AM. Monday through Friday service begins at 7:10 AM at the Oroville Transit Center (Mitchell & Spencer) and ends at 6:50 PM at the Oroville Transit Center (Mitchell & Spencer). Total running time for Route 27 is 20 minutes. Route 27 is through routed with route 24.

Major stops and timepoints on Route 27 are: Oroville Transit Center (Mitchell & Spencer), Las Plumas High School and Meyers & D St.

Days and Hours of Operation and Fleet Requirement

The following table summarizes the services that will be provided on B-Line and shows the days and hours of operation of all fixed route services. The table also shows how many buses are required for each route (fleet requirement) and peak-hour headways.

Route	Hours of Operation	Fleet Requirement	Peak Hour Headway
Intercity Routes	Cporation	Roquiromont	nouunuy
Route 20 Chico – Oroville	Monday – Friday 5:50 AM – 8:00 PM Saturday/Sunday 7:50 AM – 6:00 PM	3	M-F: 60 min. Sat/Sun: 120 min.
Route 30 Oroville – Gridley – Biggs	Monday – Friday 7:45 AM – 4:50 PM Saturday 8:47 AM – 5:00 PM	1	M-F: 240 min. Sat: 120 min.
Route 31 Paradise – Oroville	Monday – Friday One round-trip: 6:45 AM – 7:33 AM and 5:05 PM – 5:56 PM	0*	M-F: One round-trip
Route 32 Gridley – Chico	Monday – Friday One round-trip: 6:40 AM – 7:40 AM and 5:20 PM – 6:20 PM	1	M-F: One round-trip
Route 40 Paradise – Chico	Monday – Friday 6:00 AM – 7:26 PM Saturday 7:50 AM – 7:03 PM Sunday 9:50 AM – 6:00 PM	3	M-F: 120 min. Sat/Sun: 120 min.
Route 41 Paradise Pines – Chico	Monday – Friday 5:50 AM – 6:53 PM Saturday 9:45 AM – 6:03 PM	1	M-F: 120 min. Sat: three trips in Magalia loop only
Route	Hours of Operation	Fleet Requirement	Peak Hour Headway
Local Chico Routes	6		
Route 2 Mangrove**	Monday – Friday 6:15 AM – 8:34 PM Saturday 8:15 AM – 7:00 PM	2	M-F: 60 min. Sat: 60 min.
Route 3 Nord/East**	Monday – Friday 6:18 AM – 9:00 PM Saturday 8:50 AM – 7:00 PM	2	M-F: 30 min. Sat: 60 min.
Route 4	Monday – Friday	2	M-F: 30 min.

Figure 1: Hours of Operation and Fleet Requirements

BUTTE COUNTY ASSOCIATION OF GOVERNMENTS

UNMET TRANSIT NEEDS ASSESSMENT FOR FISCAL YEAR 2018/19

PAGE 13

First/East**	6:15 AM – 9:00 PM		Sat: 60 min.
	Saturday		
Saturday 8:50 AM - 7:00 PMRoute 5 E. 8th StreetMonday - Friday 6:15 AM - 8:34 PM Saturday 8:15 AM - 7:00 PMRoute 7 Courthouse/East**Monday - Friday 6:45 AM - 5:30 PM		2	M-F: 30 min.
		2	Sat: 60 min.
Saturday 8:50 AM - 7:00 F Route 5 Monday - Frida E. 8 th Street 6:15 AM - 8:34 F Saturday 8:15 AM - 7:00 F Route 7 Monday - Frida Courthouse/East** 6:45 AM - 5:30 F			Sat. 00 min.
Route 7		1	M-F: 60 min.
Route 8	Monday – Thursday	1	M-F: 30 min.
Nord**	7:34 AM – 9:34 PM		
	Friday		
Deute 0	7:34 AM – 4:04 PM	4	
Route 9 Oak/Warner/Cedar*	Monday – Thursday	1	M-F: 30 min.
vak/wamer/Cedar	7:33 AM – 10:01 PM Friday		
	7:33 AM – 4:01 PM		
Route 14	Monday – Friday	3	M-F: 20 min.
Park/Forest/MLK	6:18 AM – 9:45 PM	5	Sat: 30 min.
	Saturday		
	7:50 AM – 6:45 PM		
Route 15	Monday – Friday	3	M-F: 20 min.
Esplanade/Lassen	Monday – Friday 6:15 AM – 9:34 PM		Sat: 30 min.
•	Saturday		
	7:50 AM – 6:34 PM		
Route 16	Monday – Friday	2	M-F: 60 min.
Esplanade/SR99	6:55 AM – 6:55 PM		Sat: 60 min.
	Saturday		
	7:55 AM – 5:55 PM		
Route 17	Monday – Friday	2	M-F: 20 min.
Park/MLK/Forest	7:30 AM – 6:05 PM		Sat: 30 min.
	Saturday 8:30 AM – 6:05 PM		
Local Oroville/Paradis			
24 Thermalito	Monday – Friday	0.5	M-F: 60 min.
*Interlined with 27	6:34 AM – 7:30 PM		
25 Oro Dam	Mondov, Fridov	0.5	M-F: 60 min.
*Interlined with 26	Monday – Friday 6:12 AM – 6:50 PM	0.5	M-F. 60 Min.
	0.12 AW = 0.30 FW		
26 Olive Highway	Monday – Friday	0.5	M-F: 60 min.
*Interlined with 25	6:33 AM – 6:21 PM	010	
27 South Oroville	Monday – Friday	0.5	M-F: 60 min.
*Interlined with 24	7:10 AM – 6:50 PM		

* Route 31 is through-routed with Route 30 and therefore does not require an extra vehicle.

** Routes 2, 3, 4 and 7 are all through-routed with each other at various times. Routes 8 and 9 are through-routed with each other.

Estimated Annual Fixed Route Vehicle Service Hours

Figure 2 provides an estimate of annual vehicle service hours for all B-Line fixed routes. Vehicle service hours are defined as all the time buses are in service during established hours and over established routes, or as specifically authorized by BCAG. All time during which buses are not in service for the purpose of transporting passengers, including but not limited to platform time, driving buses to or from Contractor facilities for any reason (maintenance, fueling, driver relief, etc.) and all other vehicle operations for purposes other than passenger transportation, do not constitute vehicle service hours.

Route	Estimated Annual Vehicle Service Hours
Intercity Routes	
20 Chico – Oroville	7,400
30 Oroville – Gridley – Biggs	1,671
31 Paradise – Oroville	475
32 Gridley – Chico	514
40 Paradise – Chico	5,256
41 Paradise Pines – Chico	4,041
Intercity Subtotal	19,357
Local Chico Routes	
2 Mangrove	4,420
3 & 4 Nord/East-First/East	9,557
5 E. 8 th Street	5,250
7 Bruce/Manzanita	1,863
8 & 9 Nord – Warner/Oak	3,435
9C Warner/Oak (Non-Student Shuttle)	407
14 & 17 Park/MLK/Forest	9,599
15 & 16 Esplanade/Lassen/SR 99	10,028
Local Chico Routes Subtotal	44,560
Local Oroville Routes	
24 & 27 Thermalito & Las Plumas	2,981
25 & 26 Central Oroville & Kelly Ridge	2,891
Local Oroville Routes Subtotal	5,872
TOTAL Estimated Fixed Route Annual Vehicle Service Hours	69,789

Figure 2: Estimated Annual Fixed Route Vehicle Service Hours

Chico Airport Express (Route 52)

The Chico Airport Express – Route 52 began service on February 27, 2017. Route 52 begins and ends in Oroville, with multiple round trips between downtown Chico and the Chico Airport, Monday through Friday. **NOTE:** For the past several years, transit service to the Chico Airport has been a regular request during the annual Unmet Transit Needs process. However, statistical analysis has not shown it would meet the required farebox recovery ratio and as such transit operating funds could not be used to implement that service. Recently, staff was successful in obtaining

the LCTOP grant to fully cover the operating cost of this service. The LCTOP grants will cover the costs of the Chico Airport Route Pilot service for up to three years, of which is currently into its second year. It will be evaluated regularly and if successful could be incorporated into the regular Butte Regional Transit service schedule.

B-Line Paratransit

The B-Line Paratransit service has combined the previous Paratransit services provided in Chico, Paradise and Oroville into one service. B-Line Paratransit provides complementary Paratransit service in accordance with the Americans with Disabilities Act. B-Line Paratransit also offers Dial-a-Ride service for seniors and persons with disabilities. To be eligible for the service, riders must be 70 years of age or older or have an impairment that prevents using the fixed route system.

The service area of B-Line Paratransit includes the Chico Urban Area, the entire Town of Paradise and portions of Paradise Pines, Wilderness Way off of Pentz Road, and the greater Oroville area, including the City of Oroville and portions of unincorporated Butte County. Services on B-Line Paratransit are operated during the same time as the fixed route services. Services are operated during the following hours:

- Monday through Friday: 5:50 AM to 10:00 PM
- Saturday: 7:00 AM to 10:00 PM
- Sunday: 7:50 AM to 6:00 PM

BCAG developed Paratransit policies and procedures that took effect on July 1, 2007. The primary purpose is to comply with Federal Transit Administration (FTA) regulations and the Americans with Disabilities Act (ADA). As part of this process, BČAG defined new Paratransit boundaries to ensure ADA compliance and implemented a new eligibility certification process. The complete B-Line Paratransit Policies and Procedures are posted on BCAG's website at www.bcag.org.

Estimated Annual Vehicle Service Hours for Paratransit: 51,000

(Actual hours vary by service area according to the fixed route schedule in that city).

Legal Holidays

Both fixed route and Paratransit service shall not be provided on the following six (6) legal holidays:

- 1. New Year's Day
- Memorial Dav
- 2. 3. 4. 5. Independence Day (July 4)
- Labor Day
- Thanksgiving Day
- 6. Christmas Day

Description of Other Transportation Services Available in Butte County

City of Gridley

The City of Gridley operates the Gridley Golden Feather Flyer paratransit service within the Gridley Urban Area. Service hours are Monday through Friday, 8:00 AM to 6:00 PM.

Amtrak Rail Service

Amtrak has limited daily rail service in Butte County from Seattle to Los Angeles, only stopping in Chico southbound twice in the very early AM hours. There is no checked baggage service and tickets cannot be purchased at the Chico location. Amtrak Thruway Service provides motorcoach/bus service as well. Schedules vary and are available by phone at 1-800-USA-RAIL. The Chico Amtrak station is located at West 5th and Orange Streets.

Greyhound Bus Service

Greyhound provides service for Butte County residents to destinations throughout California and most of the country. There are two ticket centers, one in Chico at 450 Orange Street and one in Oroville at Tom's Sierra Chevron, 890 Oro Dam Blvd. Greyhound has two trips per day, seven days a week going south to Marysville and Sacramento and two trips per day going north to Redding.

Other Transportation

Privately owned taxi cab services, limousine services, airport shuttle services and nonemergency medical transporters are available in Butte County. Glenn Ride offers Monday-Saturday services between Butte County and Glenn County with pick-up points in Chico.

Adequacy of Transit Service for Transit Dependent Groups

In 2006, 2010 and 2015 BCAG implemented significant revisions to specific routes in the system in an effort to remedy timing and operational issues. BCAG is continually evaluating the system to improve performance and makes minor route revisions as necessary, which are reflected in the schedule.

BCAG manages a Coordinated Transportation Working Group (CTWG) that includes staff from social service agencies throughout the County. One of the main purposes of this group is to coordinate with other agencies in Butte County to provide needed transportation services. During the 2007/08 work program, BCAG developed a Public Transit – Human Services Transportation Coordinated Plan in consultation with the SSTAC and CTWG. Key stakeholders included Peg Taylor Center, Independent Living Services of Northern California, Department of Rehabilitation, Butte County Behavioral Health, City of Chico, Chico Community Shelter Partnership, Butte County Department of Employment and Social Services, Passages Adult Resource Center, Merit Medi-Trans, Work Training Center and Feather River Tribal Health.

The primary purpose of the Plan is to ensure communication between the various agencies which provide some type of transportation services to those individuals who require assistance. An analysis of existing services was made as well as project recommendations that agencies may apply for grant funding for toward assisting in coordinated efforts.

BCAG completed a Market Based Transit Study in 2010. This study was an in-depth analysis of the B-Line fixed route system which resulted in several major service changes and improvements. The study provided a way to survey passenger needs and wants, meet local unmet transit needs and, ultimately, provide the best possible fixed route service to the residents of Butte County based on resources available.

BCAG completed a Transit & Non-Motorized Plan in 2015, which includes an in-depth look at the current transit system and suggestions for future improvements.

Additional information regarding these studies can be found on BCAG's website at www.bcag.org. BCAG continues to strive to provide the best possible service with available resources; and is dedicated to improving transportation services in the region.



Community Outreach

Public Workshops for Unmet Transit Needs were held in Chico, Gridley, Oroville and Paradise with a final public hearing before the Butte County Association of Governments Board of Directors. In addition to published notices, the announcements were also placed on every transit vehicle in the B-Line fleet, announced on the company website and social networking page, http://www.facebook.com/blinetransit; and emailed to community social service agencies. See Appendix A for announcements and affidavits of publication. While only one public hearing is required, BCAG held four public workshops as well as a "formal" hearing before the BCAG Board of Directors Board during the month of February. In addition, BCAG solicited comments by telephone, e-mail and comment cards available on all buses.



Analysis of Comments Received

Definitions of "Unmet Transit Needs" and "Reasonable to Meet"

Transportation Development Act (TDA) law requires BCAG to adopt the definitions for the terms "unmet transit needs" and "reasonable to meet". These definitions were adopted by the Butte County Association of Governments on April 21, 1994 and amended per recommendation of the Social Services Transportation Advisory Council on October 23, 2003. See Appendix C for BCAG Board of Director minutes approving adopted definitions of Unmet Needs.

In making a finding on whether or not an unmet need is reasonable to meet, BCAG analyzes whether all four evaluation criteria listed below are met. If one criterion is determined to make the request unreasonable to meet, there is no need to apply the other criteria.

Unmet Transit Needs Definition

Unmet Transit Needs are those trips required, but currently not provided, and not scheduled to be provided within Butte County for individuals dependent on public transit to maintain a minimum standard of living.

Reasonable to Meet Definition

Reasonable to meet shall include all of the following factors:

- 1. Cost Effectiveness: The cost to provide the service will meet the minimum farebox recovery ratio.
- 2. Economy: The project can be implemented at reasonable cost.
- 3. Community Acceptance: Support exists, indicated through the public hearing process.
- 4. Operational Feasibility: The service must be safe to operate.

Possible Findings for Unmet Transit Needs Process by Board of Directors

The Transportation Development Act Section 99401.5(d) states that the Board shall make one of the following findings:

- 1. There are no unmet transit needs;
- 2. There are no unmet transit needs that are reasonable to meet;

3. There are unmet transit needs, including needs that are reasonable to meet.

Comments that are NOT defined as an "Unmet Transit Need"

Testimony in the following areas, by definition are **not** considered **unmet transit needs**. They may be legitimate concerns and/or comments and will be directed toward the appropriate departments for further consideration.

- 1. More bus shelters
- 2. Equipment issues (i.e. more bicycle racks, new vehicles, fareboxes)
- 3. Minor route modifications and/or modifications made for convenience
- 4. Connections outside the County
- 5. More frequent service

Analysis Requirements and Assumptions

The farebox recovery ratio is the ratio of fares to operating costs for transit service. The minimum required ratio to implement a new service for urban fixed route is 20%. For rural fixed route and all paratransit services, the minimum ratio is 10%. These requirements are set by the Transportation Development Act.

through the month	of June 2017. The following mum farebox recovery ratios	IS USED I fares received from July 2016 data is used for the analysis to . These figures are updated
Farebox Recovery	/ Average fare per passenge	er (July 2016 – June 2017)
<u>System</u>	Total Fares (fiscal audit)	Total Passengers
B-Line Rural F.R.	\$505,141	321,834
<u>B-Line Urban F.R.</u> Total Fixed Route	<u>\$760,310</u> \$1,265,451	<u> </u>
B-Line Rural Para	\$161,712	77,990
B-Line Urban Para		88,313
Total Paratransit	\$348,094	166,303
System Average	e Service Hour Cost Ave	rage Fare / Passenger
Fixed Route (F.R.)	\$89.26	\$ 1.06
Paratransit	\$66.40	\$ 2.19

Analysis of Public Testimony

The following is testimony received during the 2017/18 fiscal year that was specifically reviewed for the Unmet Transit Needs process. All testimony received is individually looked at but some comments are too general in nature to be properly analyzed. Live testimony is summarized to state only the perceived unmet transit need. Similar comments are grouped together with a common response at the end of the grouping. Some testimony does not meet the definition for Unmet Transit Needs and will not be analyzed for the purpose of this document. However, this testimony has been forwarded on to the appropriate department for consideration and may be met through a different avenue or used for future planning efforts.

COMMENTS REGARDING SERVICE EXPANSION:

• Service was requested to Chico Airport, especially in light of companies with large employee bases conducting business there.

FINDING \rightarrow This is an Unmet Transit Need that is not Reasonable to Meet. Based on the population density and estimated ridership generated by employment in the area, combined with the amount of hours it would take to implement this service, it would not meet Criterion 1 – Cost Effectiveness; the revenues generated from providing the service would not meet the minimum farebox recovery ratio of 20%. However, than being said, grant fund was successfully obtained that would allow for a pilot program to provide service to the Chico Airport Industrial Park, outside of the Unmet Needs Process, for a period of up to three years.

• Service was requested to the Hegan Lane Business Park area.

FINDING \rightarrow This is an Unmet Transit Need that is not Reasonable to Meet. Based on the estimated ridership generated it would not meet Criterion 1 – Cost Effectiveness; the revenues generated from providing the service would not meet the minimum farebox recovery ratio.

STOPS/ROUTES REQUESTED:

• Several requests for additional stops along current routes were received.

FINDING \rightarrow Requests for additional stops along existing routes, along with requests for shelters to be installed at existing stops, do not meet the definition of Unmet Transit Need, unless there are no stops available within a reasonable walking distance. On local routes, the average distance between B-Line bus stops is less than a quarter mile. Which means along the route, on average, a passenger is always within 250 yards of a stop. This being said, although not an unmet need, all requests for additional stops are considered from an operational viewpoint.

• Specific requests have come in for direct service on Route 20 between Oroville and the North County Courthouse in Chico.

FINDING \rightarrow This does not meet the definition of Unmet Transit Need since, with transfers, service to this location is currently available. However, that being said, although not an unmet need, the timing of the transfers involved can be given a closer look to see if they can streamlined.

• A specific request was received for a route from the owners of an apartment complex near Ivy and 11th in Chico.

FINDING \rightarrow This does not meet the definition of Unmet Transit Need since there is a current route, along with bus stops within a ¹/₄ mile of the complex. With a stop this close, it is considered being served.

 Bus should be able to use the red curbs in front of grocery stores to drop off passengers.

FINDING \rightarrow This is an operation issue and does not meet the definition of Unmet Transit Need. However, that being said, although not an unmet need, this idea would be considered from an operational viewpoint if allowed by city/county ordinances. Currently only emergency vehicles are allowed to utilized red zones.

• In Oroville combine routes 25 & 27 into a single route and have routes 24 and 26 each operate with on its own route. This would reduce the waiting time and help the on-time performance of the Oroville routes.

FINDING \rightarrow This is an operation issue and does not meet the definition of Unmet Transit Need, since service already exists. However, that being said, although not an unmet need, this idea to improve the routing in Oroville is understandable. The main issue with this suggestion is that it would require another full vehicle to operate in Oroville, raising the total from two to three. Although this particular solution is not feasible, changes to improve the service in Oroville are currently being considered from an operational viewpoint and route modifications are being looked at.

ROUTE TIMES

• Would like midday direct service (Route 31) between Paradise and Oroville.

FINDING \rightarrow There is currently one morning trip from Paradise to Oroville and one return trip in the evening. Additional direct trips have been requested, since the only other way to travel between Paradise and Oroville is via Chico. This is an Unmet Transit Need that is not Reasonable to Meet. Based on the estimated ridership generated it would not meet Criterion 1 – Cost Effectiveness; the revenues generated from providing the service would not meet the minimum farebox recovery ratio. Although at this time it does not meet the minimum standards, based on the number of times it has been requested, this route will be reviewed on a regular basis to see if it might be feasible in the future.

• Would like better spacing of timing on Routes 40 & 41 between Chico and Paradise.

FINDING \rightarrow Requests for adjusted timing does not meet the definition of Unmet Transit Need, since service is currently available. However, that being said, the need for more efficient service is understood. Staff will look at the timings of these routes to see if they can create better spacing between them.

• Would like to see more frequent service to/from Magalia.

FINDING \rightarrow Requests for more frequent service does not meet the definition of Unmet Transit Need, since service is currently available.

SUNDAY SERVICE:

• Need Sunday service in Chico and Magalia

FINDING \rightarrow The need for transit service on Sundays is an Unmet Transit Need. It is not reasonable to meet due to Criterion 1 – Cost Effectiveness. Based on Saturday service passenger numbers and projected ridership on Sundays, the estimated farebox recovery ratio in Chico would be 8% and even lower in Magalia. The required minimum farebox recovery ratio is 20% in Chico and 10% in other areas of the county.

SATURDAY SERVICE:

• Would like service in the Oroville area on Saturdays.

FINDING \rightarrow Right now, minimal Saturday service is provided in Oroville via Regional Route 20. The need for localized Saturday service in Oroville is a need that is not reasonable to meet based on Criterion 1 – Cost Effectiveness. Based on weekday service passenger numbers and projected ridership, the requested service would not meet the minimum farebox recovery ratio of 10%. The estimated farebox recovery ratio for Saturday service in Oroville is 5.79%.

• Would like Saturday service on Route 7 in Chico.

FINDING \rightarrow The need for Saturday service in the Bruce Road/California Park area is a need that is not reasonable to meet based on Criterion 1 – Cost Effectiveness. Based on weekday service passenger numbers and projected ridership, the requested service would not meet the minimum farebox recovery ratio. Even the current weekday service is below the needed minimum ridership, so the route is active so that some service is available to that area. Saturday ridership is typically only about 60% of weekday service.

MAGALIA CONNECTIONS:

• Would like better connection times to other routes from Magalia.

FINDING \rightarrow Requests for adjusted timing does not meet the definition of Unmet Transit Need, since service is currently available. However, that being said, the need for better connection times and more efficient service is understood. Staff will look at the timings of these routes to see if they can create better connectivity between them.

SPECIAL EVENTS:

• Extend service hours during events, such as the Silver Dollar Fair, so people would be able to more fully partake in those events.

FINDING \rightarrow Requests for extended hours for special events does not meet the definition of Unmet Transit Need. However, that being said, if outside funding were provided to operate such a service the idea could be considered from an operational viewpoint.

EXTENDED SERVICE:

- Would like later service in Oroville (weekdays).
- Would like later Saturday service in Chico.
- Would like later service from Chico to Paradise.

FINDING \rightarrow Later weekday hours in the Oroville area, later Saturday hours in the Chico area, and a later run from Chico to Paradise are Unmet Transit Needs. However, these needs are not reasonable to meet based on Criterion 1 – Cost Effectiveness. Based on current ridership of the last three runs of the day and the fact that there are declining levels of ridership with each additional run, it is estimated that later runs will not meet the minimum farebox recovery ratio of 10% (in Oroville) and 20% (in Chico).



Unmet Transit Needs Findings and Recommendations

Recommendations

After consideration of all testimony received during the 2017/18 fiscal year Unmet Transit Needs process, BCAG finds that there are no Unmet Transit Needs that are Reasonable to Meet. A recommendation to approve the Unmet Transit Needs Assessment for the 2018/19 fiscal year is made to the BCAG Board of Directors.

BCAG is committed to improving B-Line fixed route and paratransit service. As ridership data is gathered and public input is received, BCAG will continue to make route modifications, add bus shelters and make improvements to better serve the public, especially those who rely on transit. All testimony received is reviewed and considered for improving B-Line Transit regardless of whether or not the testimony fits the definitions used for the unmet transit needs process.

Social Service Transportation Advisory Council Review

Government Code 99238 states, "Each transportation planning agency shall provide for the establishment of a social services transportation advisory council for each county operating under a joint power agreement, which is not subject to the apportionment restriction established in Section 99232." Committee members must include representation from senior citizens and disabled transit user groups, social service providers to seniors, disabled and low-income persons, transportation providers to seniors, disabled and low-income persons and CTSAs.

The 2018/2019 Transit Needs Assessment was presented to the Butte County Social Service Transportation Advisory Council on May 8, 2018. The Council reviewed the Assessment and unanimously supported staff's recommendation. See Appendix B for the current SSTAC membership roster.

TABLE OF APPENDICES

APPENDIX C

BCAG Board of Directors Summary Minutes of October 23, 2003 Approving TDA Definitions	
for "Unmet Transit Needs" and "Reasonable to Meet"	3

APPENDIX D

APPENDIX E

Resolution of the Butte County Association of Governments Making Findings Regarding	
Unmet Transit Needs Affecting Fiscal Year 2017/2018 4	13

APPENDIX A

PROOF OF PUBLICATIONS





Transit Taking You Where You Need to Go?

Butte County Association of Governments (BCAG) is requesting comments from the public on unmet transit needs. Members of the public are invited to submit comments by **mail**, **email**, **phone**, **fax**, **internet or in person** or at one of the below meetings. All testimony received is given equal consideration.

Public Workshop Schedule

Oroville

Monday, **February 12, 2018**, 11:30 am – 12:30 pm ~ City of Oroville Council Chambers ~ 1735 Montgomery Street

• Paradise

Monday, **February 12, 2018**, 2:00 pm – 3:00 pm ~ Paradise Town Hall ~ 5555 Skyway

<u>Chico</u>

Tuesday, **February 13, 2018**, 1:00 pm – 2:00 pm ~ Butte County Library – Chico Branch ~ 1108 Sherman Avenue

Gridley

Thursday, **February 15, 2018**, 1:00 pm – 2:00 pm ~ City of Gridley Community Room ~ 685 Kentucky Street

Butte County

Thursday, **February 22, 2018**, 9:00 am ~ Public Hearing at BCAG Board Meeting ~BCAG Council Chambers ~ 326 Huss Drive, Chico

Please note that workshops will not end until all comments have been received

Comments are due by 5:00 p.m. Thursday, February 22, 2018

If you have comments and are unable to attend, please contact BCAG:Mail:Butte County Association of Governments, 326 Huss Drive, Suite 150, Chico, CA 95928Email:jpeplow@bcag.orgPhone: (530) 809-4616Fax: (530) 891-2979

Si desea comentar las necesidades de B-Line, pero no habla inglés, por favor envíelas por correo o por correo electrónico a BCAG, y se traducirán para su consideración.

Chico Enterprise-Record

400 E. Park Ave. Chico, Ca 95928 530-896-7702 erlegal@chicoer.com 2120552

BUTTE COUNTY ASSOCIATION OF GOVERNMENTS 326 HUSS DR STE 150 CHICO, CA 95928-8265

IN THE SUPERIOR COURT OF THE STATE OF CALIFORNIA, IN AND FOR THE COUNTY OF BUTTE

In The Matter Of 1819 UTN Public Workshop

AFFIDAVIT OF PUBLICATION

STATE OF CALIFORNIA COUNTY OF BUTTE

The undersigned resident of the county of Butte, State California, says:

That I am, and at all times herein mentioned was a citize of the United States and not a party to nor interested the above entitled matter; that I am the principal clerk the printer and publisher of

> The Chico Enterprise-Record The Oroville Mercury-Register

That said newspaper is one of general circulation a defined by Section 6000 Government Code of the State California, Case No. 26796 by the Superior Court of the State of California, in and for the County of Butte; the said newspaper at all times herein mentioned was printe and published daily in the City of Chico and County Butte; that the notice of which the annexed is a tru printed copy, was published in said newspaper on the following days:

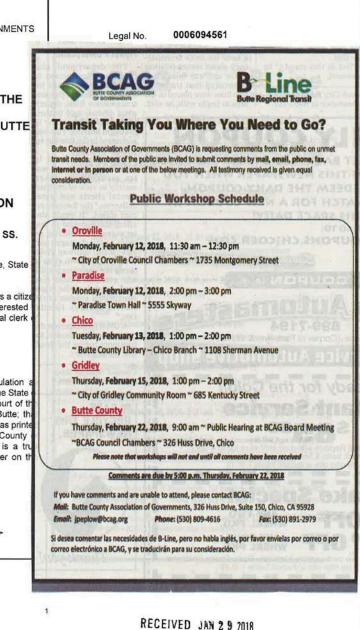
01/24/2018

Dated January 24, 2018 at Chico, California

J. Match

(Signature)

1.045-01/27/16



BUTTE COUNTY ASSOCIATION OF GOVERNMENTS UNMET TRANSIT NEEDS ASSESSMENT FOR FISCAL YEAR 2018/19

AFFIDAVIT PROOF OF PUBLICATION

NO. BCAG

In The Matter of

PUBLIC WORKSHOP SCHEDULE

(State of California) (County of Butte) as The undersigned resident of the County of Butte, State of California, says:

That I am, and at all time herein mentioned was a citizen of the United States and not a party to nor interested in the above entitled matter; that I am the principal clerk of the printer and publisher of:

The Gridley Herald

That said newspaper is one of general circulation as defined by Section 6000 Government Code of the State of California, Case No. 27,207 by the Superior Court of the State of California, in and for the County of Butte; that said newspaper at all times herein mentioned was printed and published twice a week (on Wednesdays and Fridays) in the City of Gridley and County of Butte; that the notice of which the annexed is a true printed copy, was published in said newspaper on the following days:

JANUARY 17, 2018

I certify (or declare), under penalty of perjury, that the foregoing is true and correct, at Gridley, California.

Dated JANUARY 17, 2018 at Gridley, California

ALICE JOHNSON-COOPER

(Signature)





Transit Taking You Where You Need to Go?

Butte County Association of Governments (BCAG) is requesting comments from the public on unmet transit needs. Members of the public are invited to submit comments by **mail, email, phone, fax,** internet or in person or at one of the below meetings. All testimony received is given equal consideration.

Public Workshop Schedule

- Oroville
- Monday, February 12, 2018, 11:30 am 12:30 pm ~ City of Oroville Council Chambers ~ 1735 Montgomery Street
- Paradise Monday, February 12, 2018, 2:00 pm – 3:00 pm
- ~ Paradise Town Hall ~ 5555 Skyway

Chico Tuesday, February 13, 2018, 1:00 pm - 2:00 pm

~ Butte County Library – Chico Branch ~ 1108 Sherman Avenue

Gridley

Thursday, February 15, 2018, 1:00 pm – 2:00 pm ~ City of Gridley Community Room ~ 685 Kentucky Street

Butte County

Thursday, February 22, 2018, 9:00 am ~ Public Hearing at BCAG Board Meeting ~BCAG Council Chambers ~ 326 Huss Drive, Chico

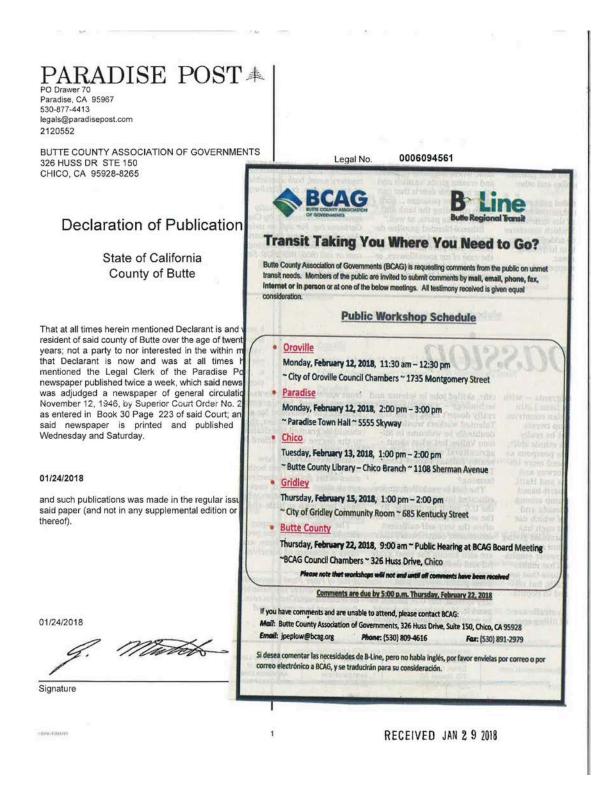
Please note that workshops will not end until all comments have been received

Comments are due by 5:00 p.m. Thursday, February 22, 2018

If you have comments and are unable to attend, please contact BCAG: Mail: Butte County Association of Governments, 326 Huss Drive, Suite 150, Chico, CA 95928 Email: jpeplow@icag.org Phane: (530) 809-4616 Fax: (530) 891-2979

Si desea comentar las necesidades de B-Line, pero no habla inglés, por favor envielas por correo o po correo electrónico a BCAG, y se traducirán para su consideración.

RECEIVED JAN 2 9 2018



APPENDIX B

Butte County Association of Governments 2017-18 Social Services Transportation Advisory Council

Name	Agency	6	at	eg	or	уF	=ill	ed	Term ends
		1	2	3	4	5	6	7	
	# required→	1	1	2	2	1	2	0	
Cameron Wise	Work Training Center	Г			Х				June 30, 2018
Jeannie Schroeder	Mains'l Services Inc.	Г		х	х	х			June 30, 2018
Robert Garcia	Mains'l Services Inc.	Г		X	х	Х			June 30, 2018
Pamela Teeter	Youth for Change	Г				х			June 30, 2018
Mary Neumann	Passages Adult Resource Ctr.	Γ		х	х	Х			June 30, 2018
Jerry Fichter	Citizen - Gridley	х				Γ		х	June 30, 2018
**Shawn O'Brien	Butte County Public Works						Х		June 30, 2018
Michael Harding	We Care A lot Foundation/FNRC	Г	Х	х	х	Γ			June 30, 2018
Forest Harlen	Disability Action Center	Г			Х				June 30, 2020
Cindy Jones	Butte County Public Works	Г	Γ			Γ	x		June 30, 2020
William Moline	Butte County DESS - CALWORKS	Г	Γ			х			June 30, 2020
Marta De Los Santos	Mains'l Services Inc.	Г		х	х	х			June 30, 2020
Debra Connors	Citizen-Chico	Г	х			Γ			June 30, 2020

** Retired from Butte County - Radley Ott will fill spot.

Category Listings as per PUC Section 99238

- 1 potential transit user who is 60 years of age or older
- 2 potential transit user who is disabled
- 3 representatives of the local social service providers for seniors
- 4 representatives of local social service providers for the disabled
- 5 representatives of local social service provider for persons of limited means
- 6 representatives from the local consolidated transportation service agency
- 7 at-large appointment
- * Citizen nominated by a Jurisdiction

APPENDIX C



SUMMARY MEETING MINUTES OF THE BUTTE COUNTY ASSOCIATION OF GOVERNMENTS OCTOBER 23, 2003

The following minutes are a summary of actions taken by the Board of Directors. Audiocassette tape of the actual meeting is available for listening in BCAG's office.

Chair Andoe called the meeting to order at 9:08 a.m., in the Chico Municipal Building, Council Chambers located at 421 Main Street, Chico, CA.

MEMBERS PRESENT:

Robert Beeler Jane Dolan Mary Anne Houx Kim Yamaguchi Alan White Gordon Andoe **MEMBERS ABSENT:** Curt Josiassen Coleen Jarvis Andria Paul-Busch Frank Cook **STAFF PRESENT:** Jon Clark Andy Newsum Ivan Garcia Janice Fratallone Jim Peplow

Supervisor Supervisor Supervisor Councilmember Mayor

Supervisor Vice-Mayor Councilmember Mayor District 1 District 2 District 3 District 5 Town of Paradise City of Oroville

District 4 City of Chico City of Biggs City of Gridley

Executive Director Project Manager Programming Manager Senior Planner Senior Planner Administrative Assistant

OTHERS PRESENT

Cheryl Burton

Steve Schoonover, Chico E-R Gail Williams, AQMD Chuck and Jeri Benedict, Citizens, TAC members Jim Rossas, Citizen, TAC member Al McGreehan, Town of Paradise, TAC member Bob Greenlaw, City of Chico, TAC member

PLEDGE OF ALLEGIANCE CONSENT AGENDA

- 1. Approval of Minutes from the September 25, 2003 BCAG Board Meeting
- 2. Approval of 2003/04 LTF/STA Claim for the City of Biggs
- 3. Authorization for the BCAG Subcommittee for Programming & Policy issues to work with Executive Director on Annual Evaluation

BUTTE COUNTY ASSOCIATION OF GOVERNMENTS UNMET TRANSIT NEEDS ASSESSMENT FOR FISCAL YEAR 2018/19 On motion by Supervisor Houx, seconded by Supervisor Dolan, it was carried to approve Consent Agenda Items 1 through 3. Board member White abstained.

BCAG Board Summary Minutes Meeting of 10-23-03 Page two

ITEMS FOR ACTION

4. 2002 Regional Transportation Improvement Program (RTIP) Amendment

Staff informed the Board that they are preparing an application for PLH discretionary funds to secure funding for the design component on the FH 171 (upper Skyway) project. The estimated cost of the FH 171 design is \$1.2 million.

Staff is proposing that \$600,000 in STIP funds be matched with \$600,000 in PLH discretionary funds to fund the FH 171 design component. The \$600,000 in STIP funds is available as a result of a previous amendment approved by the Board to exchange CMAQ funds for STIP funds on the SR 99 Durham/Pentz signalization & the SR 99 Gridley design widening projects.

Staff has reviewed this item with the Transportation Advisory Committee (TAC) and they support staff's proposal. Staff and the TAC recommend the Board program \$600,000 in RIP/STIP funds in 2004/05 FY by amending the 2002 RTIP.

Supervisor Yamaguchi asked if federal funds would likely be obtained? Staff indicated that it was optimistic that the federal funds could be obtained if there is \$600,000 in local matching support.

In March 2004, staff will attend the tri-agency meeting to lobby for the additional \$600,000 and go over the environmental schedule. Staff will work with Congressman Herger to secure the discretionary funds and lobby funds for the design component.

Staff informed the Board that at the public meeting in Stirling City, there was a representative from Federal Highways who indicated that the PLH program is focused on projects that have a lot of public support. It was apparent at the public meeting that this project is extremely important to the public and to the residents near the project area.

On motion by Board member White, seconded by Supervisor Yamaguchi, it was unanimously moved to approve the 2002 RTIP/STIP Amendment.

5. 2002 Federal Transportation Improvement Program (FTIP) Amendment

Insufficient funding in the state highway account is impacting Caltrans' ability to complete the environmental mitigation and will delay the construction on SR 149 until May 2005. Staff recommends the Board shift \$5.8 million in federal demo funds from the SR 70 Ophir Road and Marysville Bypass projects to the SR 149 project. An equal amount of STIP funds, \$5.8 million, will be shifted back to the SR 70 Ophir & Bypass projects. This shift doesn't change the delivery of the SR 70 projects and will ensure that the environmental mitigation for the SR 149 project is completed making the project ready for construction. The issue is cash flow. These federal funds were secured through Congressman Herger and are available now. Staff informed the Board they want to get as much done on SR 149 up to construction.

Supervisor Yamaguchi asked if the shifting of monies would hurt the other two projects? Staff replied that the projects would not be hurt or delayed. If the funds are shifted, mitigation can get done on SR 149 to make the project ready for construction when the funding is available.

On motion by Supervisor Yamaguchi, seconded by Board member White, it was unanimously moved to approve the 2002 FTIP Amendment.

BCAG Board Summary Minutes Meeting of 10-23-03 Page three

6. <u>Approval of Transportation Development Act (TDA) Definitions for "Unmet Transit Needs"</u> <u>and "Reasonable to Meet"</u>

Staff informed the Board, that a main element of the unmet transit needs process is the definition of "Unmet Transit Needs" and "Reasonable to Meet." This Board adopts the definitions that staff uses within the county. The current definitions were last adopted in 1994. The Social Services Transportation Advisory Committee (SSTAC) performed a comprehensive analysis of the definitions. The SSTAC recommended to amend the old definitions and make the new definitions more concise and easier to understand. By adopting the new definitions, it may be easier to find transit recommendations.

On motion by Supervisor Beeler, seconded by Supervisor Yamaguchi, it was unanimously moved to approve the new definitions for "Unmet Transit Needs" and "Reasonable to Meet".

APPENDIX D

2017/18 TDA Local Transportation Fund (LTF) and State Transit Assistance (STA) Fund Annual Project and Expenditure Plan Worksheets and Fund Distribution Charts by Jurisdiction BUTTE COUNTY ASSOCIATION OF GOVERNMENTS

LOCAL TRANSPORTATION FUND (LTF) AND STATE TRANSIT ASSISTANCE (STA) FUND ANNUAL PROJECT AND EXPENDITURE PLAN

Butte County Public Works

Claimant:

Fiscal Year

2017/2018 Revised April 2018

			SOURCE OF FUNDING	DNIC		
	CLAIM	CLAIMED FUNDS	CLAIMEI	CLAIMED FUNDS	OTHER FUNDING SOURCES	G SOURCES
	TDA - LTF		TDA - STA	ΓA		
		PUC Article &			OTHER	
TDA STATUTE DESCRIPTION & LOCAL AGENCY PROJECT TITLE	LTF \$ amount Section	Section	STA \$ amount	CCR Section	FUNDS	SOURCE
						Fund 0131
Support of Public Transp System / B Line Ops. FIXED ROUTE	170,623	170,623 Art 4. Sec. 99260 (a)	561,194	561,194 Art 4, Sec 6730 (a)	1,014	Balance
Support of Public Transp System/ B Line Ops. PARATRANSIT	671,166	671,166 Art. 4, Sec. 99260 (a)		Art 4, Sec 6730 (a)		
Transit Fund 0131 Administration-County's Support Services		Art 3, Sec 99233.1				
Payment Under Contract for Public Transportation Gridley Flyer	2,700	2,700 Art 8, 99400 (c)				
Passenger Rail Service Amtrak-Chico	1,680	1,680 Art 8, 99400 (b)				
Streets and Roads - Road Maintenance Incl. Transp. Planning	1,297,411	1,297,411 Art 8, 99402			6,131	Fund 0131 Balance

2,700 1,680 1,303,542

732,831 671,166

TOTAL

: 809-4616
ulie Quinn
or JL
Garcia
Ivan
BCAG-
538-7681
Jones
Cindy
al Contact:
Loc

2,711,919

7,145

561,194

2,143,580

SUB TOTAL

TDA Revenue Classification: Audite TDA Fund held by County: Transit STA 17-18 Apport Transit LTF 17-18 Apport Subtotal - Transit Transportation LTF 17-18 Apport Transportation LTF 17-18 Apport	Audited 16/17 Fund Balance 1,014 1,014 6.131	1//18 Revenue	81/11	Estimated 1 //18		1/-18 A	11-18 APPORTIONMENTS	SIN
t Subtotal - Transit <u>18 Apport</u> TOTAL TDA Fund	Balance - 1,014 1,014 6 131	Revenue						
t Subtoti 18 Apport TOTAL	- 1,014 1,014 6.131		Claimed	Fund Balance		LTF	STA	Total
F G	- 1,014 1,014 6.131				2	2,143,580	561,194	2,704,774
F G	1,014 1,014 6.131	561,194	561,194					
F G	1,014 6.131	846,169	847,183		i			
1	6.131	1,407,363	1,408,377	·	IDA Fund Distribution	d Distrib	ution	
TOTAL TDA Fund		1,297,411	1,303,542		ŭ	County		
	7,145	2,704,774	2,711,919					
					Transit Bline		Ctreate 2.	
	-16-	16-17 Carryover			52%		Boade	
B Line Obligations: Oper	Operating	Credit		Total			48%	
Fixed Route	818,023	(85,192)		732,831				
Paratransit	700,292	(29,126)		671,166	Transit Other & Rail	7		Riveles &
Total	1,518,315	(114,318)	5	1,403,997	%0	-		Peds 0%
Distribution Summary For FY 17/18 Apportioned Funds Only & for Pie Charl	ortioned Funds	Only & for Pie Ch	hart					
Rail	1,402,983 (LTF & STA) 4,380 (LTF)	= & STA) =)						
es & Peds s & Roads	- (LTF) 1,297,411 (LTF)	ÊÊ						
Total	2,704,774							

BUTTE COUNTY ASSOCIATION OF GOVERNMENTS UNMET TRANSIT NEEDS ASSESSMENT FOR FISCAL YEAR 2018/19 BUTTE COUNTY ASSOCIATION OF GOVERNMENTS

LOCAL TRANSPORTATION FUND (LTF) AND STATE TRANSIT ASSISTANCE (STA) FUND ANNUAL PROJECT AND EXPENDITURE PLAN

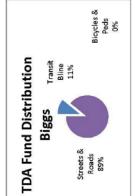
City of Biggs

Fiscal Year 2017/2018

					Re	Revised April 2018	8
			SOURCE OF FUNDING	NDING			
	CLAIN	CLAIMED FUNDS	CLAIMED FUNDS	SDND:	OTHER FUNDING SOURCE	G SOURCES	
	TDA - LTF		TDA - STA	STA			
TDA STATUTE DESCRIPTION & LOCAL AGENCY PROJECT TITLE LTF \$ amount	LTF \$ amount	PUC Article & Section	STA \$ amount	CCR Section	OTHER FUNDS	SOURCE	TOTAL
Support of Public Transp System / B Line Ops. FIXED ROUTE	6,983	6,983 Art 8. Sec. 99400 (c)		Art 4, Sec 6731 (b)			6,983
Streets and Roads - Road Maintenance Incl. Transp. Planning	56,997	56,997 Art 8, 99402					56,997
							×
							×.
SUB TOTAL	63,980		2		×.		63,980
			Local Contact: Mai	Local Contact: Mark Sorensen 868-5393			
TDA Revenue Classification: Audited 16/17	17/18	17/18	Estimated 17/18				
Fund Balance	Revenue	Claimed	Fund Balance		FY 17/18	FY 17/18 APPORTIONMENTS	IENTS
Transit Funding held by City:			,		LTF	STA	Total
Transit- LTF 17-18 Apport 4	6,983	6,983	4		63,980	* 0	63,980
Transportation funding held by City:			Ľ	-	* County/Biggs STA swap \$11,993	TA swap \$11,	63

IDA Revenue Classification:		VILIGI DATIDNY	81//1	01/1	Estimated 17/18
		Fund Balance	Revenue	Claimed	Fund Balance
Transit Funding held by City:				,	,
Transit- LTF 17-18 Apport		4	6,983	6,983	4
Transportation funding held by City:	City:				
Transportation- LTF 17-18 Apport	Apport	136,845	56,997	56,997	136,845
	Total TDA Fund	136,849	63,980	63,980	136,849
B Line Obligations:		Operating Obligation	16-17 Carryover Credit		17/18 Annual Expense
Fixed Route	I	7,955	(972)	,	6,983
Total	I	7,955	(972)		6,983

Distribution Summary For FY 16/17 Apportioned Funds Only & for Pie Chart Transit Bline 6,983 (LTF) Transit Other & Rail -Bicycles & Peds 56,997 (LTF) Trets & Roads 56,997 (LTF) Total 63,980



Claimant:

BUTTE COUNTY ASSOCIATION OF GOVERNMENTS LOCAL TRANSPORTATION FUND (LTF) AND STATE TRANSIT ASSISTANCE (STA) FUND ANNUAL PROJECT AND EXPENDITURE PLAN Cfty of Chico

ī
Ĕ
a
ΰ

Fiscal Year 2017/2018

					. 62	Revised April 2018	~
			SOURCE OF FUNDING	9			ſ
	CLAI	CLAIMED FUNDS	CLAIMED FUNDS	FUNDS	OTHER FUNDING SOURCES	G SOURCES	
	TDA - LTF		TDA - STA				
TDA STATUTE DESCRIPTION & LOCAL AGENCY PROJECT TITLE	LTF \$ amount	PUC Article & Section	STA \$ amount	CCR Section	OTHER	SOURCE	TOTAL
Support of Public Transp System / B Line Ops. FIXED ROUTE	833,686	833,686 Art 4. Sec. 99260 (a)	587,866	587,866 Art 4, Sec 6730 (a)			1,421,552
Support of Public Transp System/ B Line Ops. PARATRANSIT	552,305	552,305 Art. 4, Sec. 99260 (a)	-				552,305
Support of Public Transp System/Transit Service (212-653)	25.991	25.991 Art 4, Sec. 99260 (a)			36,000	Parking Fund 853 / Other Revenue	61,991
Passenger Rail Operations & Capital / Transportation -Depot (212-659)	48,088	Article 8, 99400 (b)					48,088
Streets and Roads Claims / Planning and Planning Process Admin/Indirect Cost [212-000] & (212-095)	79,291	Article 8, 99402					79,291
Projects for Pedestrians and Bicycles / Transportation (212-654)	96,941	Article 8, 99400 (a)					125,000
Streets and Roads Claims / Planning and Planning Process Transportation-Planning (212-655)	132,874	Article 8, 99402					150,000
Streets and Roads - Road Maintenance Incl. Transp. Planning (9001)	100,000	Article 8, 99402					100,000
Capital Projects (bike/ped) 13046, 24112, 50160, 50166, 5037, 50347	400,820	Article 8, 99400 (a)					400,820
Capital Projects (roads) 50336, 50337	278,432	Article 8, 99400 (a)			66,373	City LTF Fund 66,373 Balance	344,805
SUB TOTAL	2,548,428		587,866		102,373		3,238,667
104 Doorse Ofseelfication. Analysis to Analysis 120(17	0121	47/40	Local Contact: Scott Dowell: 879-7329		BCAG - Ivan Garcia or Julle Quinn : 809-4616	a or Julie Quinn	: 809-4616
	Revenue	Claimed	Fund Balance		FY 17/1	FY 17/18 APPORTIONMENTS	ENTS
Transportation Fund held by City:					Ľ۱	STA	Total
Transit STA 17-18 Apport	587,866	587,866			2,548,428	587,866	3,136,294
Transit LTF 17-18 Apport	1,460,070	1,460,070					
Subtotal Transit/ Dail	2 DAT 936	3 DAT 936					

SUB TUTAL		2,348,428		002'/20	
				Local Contact: Scott Dowell: 879-732	ell: 879-732
TDA Revenue Classification:	Audited 16/17	17/18	17/18	Estimated 17/18	
	Fund Balance	Revenue	Claimed	Fund Balance	
Transportation Fund held by City:					
Transit STA 17-18 Apport	,	587,866	587,866		
Transit LTF 17-18 Apport	•	1,460,070	1,460,070		
Subtotal Transit/ Rail	÷	2,047,936	2,047,936	·	
Transportation LTF 17-18 Apport	1,557,001	1,088,358	1,154,731	1,490,628	
Total Transportation Fund	1,557,001	3,136,294	3,202,667	1,490,628	
B Line Obligations:	Operating Obligation	16-17 Carryover Credit		17-18 Annual Expense	
Fixed Route Paratransit	1,553,154 565,812	(131,602) (13,507)		1,421,552 552,305	
Total	2,118,966	(145,109)		1,973,857	
Distribution Summary For FY 17/18 Apportioned Funds Only & for Pie Charl	r FY 17/18 Apportio	ned Funds Only & for	Pie Charl		a.
Transit Bline	1,973,857	,973,857 (LTF & STA)			
Transit Other & Rall Bicycles & Peds	497.761	(LTF) (LTF)			
Streets & Roads	590,597	(LTF)			
I DIGI	100'001'0				

ibution				Transit Bine 63%	
TDA Fund Distribution	Chico	Streets & Roads 19%		Kall	Transit Other 2%
			1	Bicycles, Peds & Rail 16%	

	ANNUAL PROJECT AND EXPENDITURE PLAN	NUAL PROJECT	ANNUAL PROJECT AND EXPENDITURE PLAN	JRE PLAN				
Claimant:	0	City of Gridley			Fiscal Year		2017/2018	
See Chayter 10 of BCAG's Transportation Development Act Workbook for detailed instructions on how to complete this form	cfor detailed instructions on how	to complete this form.					Revised April 2018	
				SOURCE OF FUNDING	10			
		CLAIMED FUNDS		CLAIMED FUNDS	SC	OTHER FUNDING SOURCES	IG SOURCES	
		TDA - LTF		TDA - SGR				
TDA STATUTE DESCRIPTION & LOCAL AGENCY PROJECT TITLE		LTF \$ amount	PUC Article & Section	STA \$ amount	CCR Section	0 THER FUNDS	SOURCE	TOTAL
Support of Public Transp System / B Line Ops. FIXED ROUTE (430-4434)	ROUTE (430-4434)	19,742	Article 8, 99400(c)					19,742
Support of Public Transp System / Gridley Golden Flyer	r (700)	106,151	106,151 Article 4, 99260 (a)	191		6,658	Taxi Fund Balance	113,000
Streets and Roads Maintenance (430)		99.264	99.264 Article 8, 99402					<u>99,264</u>
SUB TOTAL		225,157		191		6,658	*	232,006
				Local Contact: Ishrat Khan 846-5695 BCAG: Ivan Garcia or Julie Quinn 809-4616	han 846-5695 BCA	G: Ivan Garcia or	Julie Quinn 809	L4616
TDA Revenue Classification:	Audited 16/17	17/18	17/18	Estimated 17/18				
	Fund Balance	Revenue	Claimed	Fund Balance		FY 17/18	FY 17/18 APPORTIONMENTS	IENTS
TDA Fund held by City: Transit I TE 17 10 Assoct		002.00	047.04			LTF	STA	Total
Transportation. LTF 17-18 Apport	511.488	99.264		511.488	-	* CountwiGnidlev STA swap £26 469	STA swap \$26	
Total TDA Fund	511,488	119.006	-	511,488				
faxi Fund Balance held by City:								
Transit- LTF 17-18 Apport	6,658	106,151	112,809	>				
Reserved for Capital		×	8	×		Gridley -	Gridley - TDA Fund	_
Total Taxi Fund	6,658	106,151	112,809			Distri	Distribution	
B Line Obligations:	Operating Obligation	16-17 Carryover Credit		17-18 Annual Expense			Transit Biline 9%	
Fixed Route	22,454	(2,712)		19,742	Stre	Streets &	~	
Total	22,454	(2.712)		19,742	08 04	Roads 44%		
Distribution Summary For FV 17/18 Apportioned Funds Only & for Pie Chart Transt Eline Transt Other Transt Other	FY 17/18 Apportioned Funds 19.742 (LTF) 106.342 (LTF)	inds Only & for Pie (.TF) .TF)	Chart		Bicycles & Peds 0%		Transit Other 47%	
Bicycles & Pods Streets & Boads	00 78/ A TEV	100						

BUTTE COUNTY ASSOCIATION OF GOVERNMENTS LOCAL TRANSPORTATION FUND (LTF) AND STATE TRANSIT ASSISTANCE (STA) FUND ANNUAL PROJECT AND EXPENDITURE PLAN

Claimant:	City of Oroville			Fiscal Year		2017/2018	
See Chapter 10 of BCAG's Transportation Development Act Workbook for detailed instructions on how to complete this form.	on how to complete this for	'n			Ľ	Revised April 2018	
			SOURCE OF FUNDING	DNIC			
	CLAIME	CLAIMED FUNDS	CLAIME	CLAIMED FUNDS	OTHER FUNDING SOURCES	VG SOURCES	
	TDA - LTF		TDA - STA	Ä			
		PUC Article &			OTHER		
TDA STATUTE DESCRIPTION & LOCAL AGENCY PROJECT TITLE	LTF \$ amount	Section	STA \$ amount	CCR Section	FUNDS	SOURCE	TOTAL
Support of Public Transp System / B Line Ops. FIXED ROUTE	82,963	82,963 Art 8. Sec. 99400 (c)	113,551	113,551 Article 4 6731(b)			196,514
Support of Public Transp System/ B Line Ops. PARATRANSIT	369.567	369.567 Art. 8. Sec. 99400 (c)				LTF Transit FB	369.567
Streets and Roads Claims- Mvers/ Wvandotte Intersection		Article 8. 99402			84.000	LTF Streets & 84.000 Roads FB	84.000
	39.701	Article 8. 99402			87.299	LTF Streets & 87.299 Roads FB	127.000
Streets and Roads Claims- Glen Ave		Article 8, 99402			14.000	LTF Streets & 14.000 Roads FB	14.000
Streets and Roads Claims- Oak Street		Article 8, 99402			341,394	LTF Streets & 341,394 Roads FB	341,394
SUB TOTAL	492,231		113,551		526,693		1,132,475
			Local Contact: Ruth Wright 538-2412		BCAG: Ivan Garo	BCAG: Ivan Garcia or Julie Quinn 809-4616	109-4616

BCAG: Ivan Garcia or Julie Quinn 809-4616 038-2412

605.782 Total

113.551 STA

LTF 492,231

FY 17/18 APPOR TIONMENTS

TDA Fund Distribution

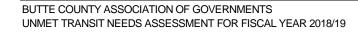
Oroville

566,081 (LTF & STA) 0 Transit Bline Transit Other Bicycles & Peds Streets & Roads Total



Transit Other 0.00%

Bline 93%



BUTTE COUNTY ASSOCIATION OF GOVERNMENTS LOCAL TRANSPORTATION FUND (LTF) AND STATE TRANSIT ASSISTANCE (STA) FUND ANNUAL PROJECT AND EXPENDITURE PLAN

Fiscal Year 2017/2018

Town of Paradise Claimant:

See Chapter 10 of BCAG's Transportation Development Act Workbook for detailed instructions on how to complete this form	alled instructions on how	to complete this form.				Revised April 2018	
			SOURCE OF FUNDING	DING			
	CLAIMEI	CLAIMED FUNDS	CLAIMED FUNDS	SONC	OTHER FUNDING SOURCES	IG SOURCES	
-	TDA - LTF		TDA - STA	TA			
TDA STATUTE DESCRIPTION & LOCAL AGENCY		PUC Article &	A REAL PROPERTY OF A REAL PROPER	and the second se	OTHER		
PROJECT TITLE	LTF \$ amount	Section	STA \$ amount	CCR Section	FUNDS	SOURCE	TOTAL
Support of Public Transp System / B Line Ops. FIXED ROUTE		At 8. Sec. 99400 (c)	148,177	Art 4, Sec 6731 (b)			148,177
Support of Public Transp System/ B Line Ops. PARATRANSIT	705,204	At 8. Sec. 99400 (c.)	14,503	14,503 Art 4, Sec 6731 (b)	50,222	50,222 Blance (LTF)	769,929
Streets and Roads- Administration & Planning process		Art 8, 99402			23,961	Fund 5900, Fund 23,961 Blance (LTF)	23,961
Streets and Roads- Almond Multi-modal (CIP 9377)		Art 8, 99402			15,000	Fund 2110, Fund 15,000 Blance (LTF)	15,000
Streets and Roads- Memorial Trailway Enhancements (CIP 9378)		Art 8, 99402			3,759	3,759 Blance (LTF)	3,759
Streets and Roads- Memorial Trailway Enhancements (CIP 9378)		Art 8, 99402			12,333	Fund 5900, Fund 12,333 Blance (LTF)	12,333
Streets and Roads- Downtown Equal Mobility (CIP 9379)		Art 8, 99402			15,000	Fund 5900, Fund 15,000 Blance (LTF)	15,000
Streets and Roads- Ponderosa Safe Routes to School (CIP 9380)		Art 8, 99402			10,000	10,000 Blance (LTF)	10,000
Streets and Roads- Skyway at Black Olive Signal (CIP 9382)		Art 8, 99402			20,000	20,000 Blance (LTF)	20,000
Streets and Roads- Systemic Safety Analysis (CIP 9384)		Art 8, 99402			25,000	Fund 5900, Fund 25,000 Blance (LTF)	25,000
Streets and Roads- Pavement Management Program (CIP 9387)	r	Art 8, 99402			60,000	60,000 Blance (LTF)	60,000
SUB TOTAL	705,204		162,680		235,275	5	1,103,159


TDA Revenue Classification:	Audited 16/17	17/18	17/18	Estimated 17/18
	Fund Balance	Revenue	Claimed	Fund Balance
Transit STA 17-18 Apport		162,680	162,680	
Transit LTF 17-18 Apport		705,204	705,204	
Transit Fund Balance/Transfer	567,601	(166.294)	50,222	351,085
Total Transit Fund	567,601	701,590	918,106	351,085
Transportation - Fund Balance	18,759	166,294	185,053	
Transportation - LTF 17-18 Apport				
Total Transportation Fund	18,759	166,294	185,053	
Total TDA	586,360	867,884	1,103,159	351,085
B Line Obligations:	Operating Obligation	16-17 Carryover Credit		17-18 Annual Expense
Fixed Route	168,730	(20,553)		148,177
Paratransit	813,205	(43,276)		769,929
Total	981.935	(63.829)		918.106

Gina Will 872-6291 x119 gwill@towno/baradise.com BCAG: Ivan Garcia or Julie Quinn 809-4616

Distribution Summary For FY 16/17 Apportioned Funds Only & for Pie Chart Transt Bine Bioyles & Peds

E

Paradise Streets & Roads 0% Transit Other 0%



APPENDIX E

Resolution of the Butte County Association of Governments Making Findings Regarding Unmet Transit Needs Affecting Fiscal Year 2018/19



BUTTE COUNTY ASSOCIATION OF GOVERNMENTS RESOLUTION NO 2017/2018-32



RESOLUTION OF THE BUTTE COUNTY ASSOCIATION OF GOVERNMENTS MAKING FINDINGS REGARDING UNMET TRANSIT NEEDS AFFECTING FISCAL YEAR 2018-2019

WHEREAS, Public Utilities Code Section 99401.5 requires that prior to making any allocation of Transportation Development Act funds not directly for public transportation purposes, that any unmet transit needs that are reasonable to meet shall be funded;

WHEREAS, the Butte County Association of Governments has adopted definitions of "unmet transit needs" and "reasonable to meet";

WHEREAS, Public Utilities Code Section 99401.5 specifically describes the procedures required prior to making the unmet transit needs findings;

WHEREAS, the Butte County Association of Governments has complied with all required procedures, including establishment and consultation with the Social Services Transportation Advisory Council, preparation of an Unmet Transit Needs Assessment, and the solicitation of public input, including a public hearing;

WHEREAS, the Butte County Association of Governments is required to make one of three findings:

- 1. There are no unmet transit needs,
- 2. There are no unmet transit needs that are reasonable to meet,
- 3. There are unmet transit needs, including needs that are reasonable to meet;

WHEREAS, it has been determined that there are no unmet transit needs that are reasonable to meet for B-Line fixed route service;

NOW THEREFORE BE IT RESOLVED that based on the definitions of "unmet transit needs" and "reasonable to meet" adopted by the Board of Directors on October 23, 2003 and the 2018/2019 Unmet Transit Needs Assessment, and in accordance with the recommendation of the Social Services Transportation Advisory Council, the Butte County Association of Governments finds that there are no unmet transit need that are reasonable to meet for B-Line fixed route service.

PASSED AND ADOPTED by the Butte County Association of Governments on the 24th day of May 2018 by the following vote:

AYES:

Connelly, Wahl, Kirk, Wilkinson, Coolidge, Jones, Dahlmeier,

Borges, Teeter, Lambert

NOES:

None

ABSENT:

None

ABSTAIN:

None

APPROVED:

BILL CONNELLY, CHAIR BUTTE COUNTY ASSOCIATION OF GOVERNMENTS

THE REAL PROPERTY AND ADDRESS

ATTEST:

JON A. CLARK, EXECUTIVE DIRECTOR BUTTE COUNTY ASSOCIATION OF GOVERNMENTS